

Planning Commission Staff Report

Meeting Date: April 3, 2018

Agenda Item: 8B

REGULATORY ZONE AMENDMENT CASE NUMBER: WRZA18-0003 (Coches/Tower)

BRIEF SUMMARY OF REQ		from Medium I	Regulatory Zone Map on two Density Suburban to Low Density
STAFF PLANNER:		ner's Name: ne Number: ail:	Eva Krause 775.328.3628 <u>ekrause@washoecounty.us</u>
DESCRIPTION For possible action, heari			
recommend approval of or the Tahoe Regulatory Zou regulatory zone from Med (MDS – 3 units/acre) to 1 (LDS – 1 unit/acre) on two 1131 and 1135 Lakeshore E	he Map, changing the ium Density Suburban Low Density Suburban o properties located at		
Applicant:	Coches, LLC; Tower, LLC		
Property Owner:	Coches, LLC; Tower, LLC		
Location:	1131 and 1135 Lakeshore Blvd.	THE	
APNs:	130-312-25; 130-312- 30		
Parcel Sizes:	1.58 acres; 1.90 acres		
Master Plan:	Suburban Residential		
Regulatory Zone:	Medium Density Suburban		
Area Plan:	Tahoe	Lake .	
Citizen Advisory Board:	Incline Village/Crystal Bay	Late Falloe	STATE ROUTE
Development Code:	Authorized in Article 821	Subje	
Commission District:	1 – Commissioner Berkbigler	propert	
Section/Township/Range:	Section 23, T16N, R18E, MDM		VICNITY MAP

POSSIBLE MOTION

I move that, after giving reasoned consideration to the information contained in the staff report and information received during the public hearing, the Washoe County Planning Commission adopt the Regulatory Zone Amendment Case Number WRZA18-0003 for Coches, LLC and Tower, LLC, having made all six findings in accordance with Washoe County Code Section 110.821.15(d). *(Motion with Findings on Page 9)*

Staff Report Contents

Explanation and Processing of a Regulatory Zone Amendment
Existing and Proposed Regulatory Zone Maps5
Analysis 6
Current Conditions
Change of Conditions
Consistency with Master Plan and Regulatory Zone Map 6
Desired Pattern of Growth
Development Suitability within the Tahoe Area Plan 6
Compatible Land Uses7
Citizen Advisory Board (CAB)7
Public Notice
Agency Comments
Staff Comment on Required Findings 8
Recommendation9
Motion
Appeal Process

Exhibit Contents

Resolution	Exhibit A
Incline Village/Crystal Bay CAB Draft Minutes	Exhibit B
Application	Exhibit C
Public Noticing Map	Exhibit D

Explanation and Processing of a Regulatory Zone Amendment

The following explains a Regulatory Zone Amendment, including its purpose and the review and evaluation process involved for an application with such a request. The analysis of the subject proposal can be found on Page 6.

The purpose of a Regulatory Zone Amendment (RZA) is to provide a method for amending the Regulatory Zone Maps of Washoe County. The Regulatory Zone Maps depict the Regulatory Zones (i.e. zoning) adopted for each property within the unincorporated area of Washoe County. The Regulatory Zones establish the uses and development standards applied to each property.

Regulatory zones are designed to implement and be consistent with the Master Plan by ensuring that the stability and character of the community will be preserved for those who live and work in the unincorporated areas of the County. A regulatory zone cannot be changed if it conflicts with the objectives or policies of the Master Plan, including area plans that further define policies for specific communities. The Master Plan is the blueprint for development within the unincorporated County. Pursuant to NRS 278, any action of the County relating to zoning must conform to the Washoe County Master Plan.

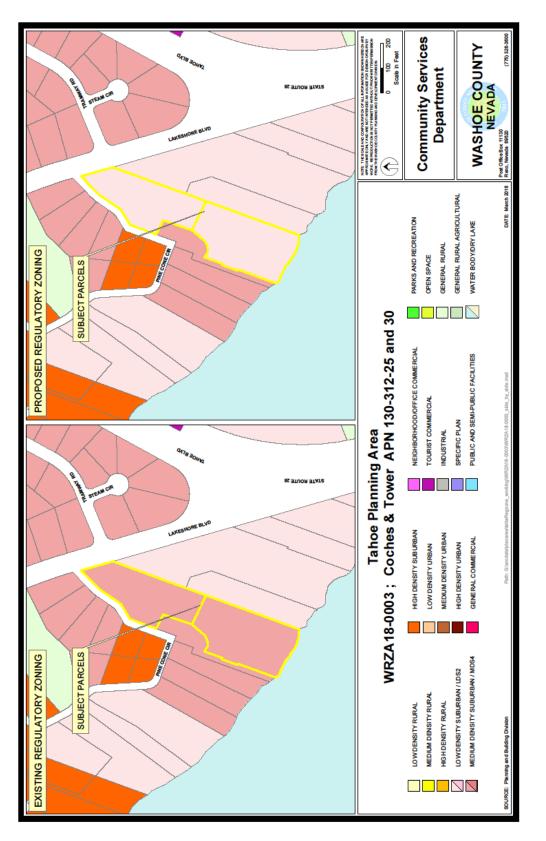
Evaluation of the proposed Regulatory Zone Amendment involves review for compliance with countywide policies found in Volume One of the Washoe County Master Plan and applicable area plan policies found in Volume Two of the Washoe County Master Plan. If the subject parcel(s) is within a Specific Plan, Joint Plan or Community Plan found in Volume Three of the Master Plan, then supplemental review shall be required to ensure compliance with the applicable plan. Additionally, the analysis includes review of the proposed amendment against the findings found in Article 821 of the Washoe County Development Code and any findings as set forth in the appropriate Area Plan.

Requests to change a regulatory zone affecting a parcel of land or a portion of a parcel are processed under Article 821, Amendment of Regulatory Zone, of the Washoe County Development Code. Rezoning or reclassification of a lot or parcel from one Regulatory Zone to another requires action by both the Planning Commission and the Board of County Commissioners.

The Planning Commission may deny a Regulatory Zone Amendment or it may recommend approval or modification of an amendment to the Board of County Commissioners. Upon an affirmative recommendation by the Planning Commission, the Board of County Commissioners is required to hold a public hearing which must be noticed pursuant to Section 110.821.20 of the Washoe County Development Code. Final action is taken by the Board of County Commissioners who may adopt, adopt with modifications, or deny the proposed amendment.



Vicinity Map



Existing and Proposed Regulatory Zone Maps

ANALYSIS

Current Conditions

Both properties are over an acre in size and have been developed with single family residences. The Tower LLC property (1135 Lakeshore), is currently being redeveloped (teardown/rebuild) and the property owner is proposing to construct a detached accessory dwelling. Per WCC 110.306.20, an accessory dwelling in the MDS regulatory zone is limited to no more than 800 square feet with a special use permit. If the property is designated LDS, the accessory dwelling would be limited to no more than 1,500 sq. ft, with an administrative permit. The applicants would like to build an accessory dwelling larger than the 800 sq. ft. currently permitted.

Change of Conditions

In 2010 Washoe County amended codes related to detach accessory dwellings to allow larger units on Low Density Suburban parcels. The property owners would like to have the same option as their neighbors to the east, to build a 1,500 sq. ft. accessory dwelling.

Consistency with Master Plan and Regulatory Zone Map

Both the existing and proposed zoning designations are a Suburban Residential Master Plan classification. The proposed zoning amendment does not increase the impact to the transportation systems, or public services and facilities as identified in the Tahoe Area Plan.

Desired Pattern of Growth

The MDS regulatory zone designation allows for third acre parcels. However, the Tahoe Regional Plan does not allow these properties to be subdivided. Each parcel is limited to one single-family residential use, and potentially one accessory dwelling. The lot sizes of the two subject properties are more in keeping with the proposed LDS regulatory zone than the existing MDS regulatory zone. The proposed regulatory zone amendment supports the desired pattern of growth within the Tahoe Area Plan.

Development Suitability within the Tahoe Area Plan

The properties are both designated as most suitable for development per the Tahoe Area Plan Development Suitability map. Both properties have been developed with single family residences. Because Incline Village is a highly desirable area to live, there is a limited number of buildable properties, and land costs are some of the highest in the Tahoe Basin; therefore many property owners are choosing to remodel their homes or redevelop their properties. That is the case with these two properties. Currently the Tower property is being redeveloped with a new single family residence and the owners are proposing to build a detached accessory dwelling. The size limit for an accessory dwelling on a property designated as MDS is 800 sq. ft. By changing the regulatory zone of these properties to LDS, the owner can apply to build an accessory dwelling, with up to 1,500 sq. ft. of living area.

Availability of Facilities

All utilities in Incline Village are served by the Incline Village General Improvement District (IVGID). Police and fire are provided and serviced by Washoe County and public roads are served by Washoe County and the Nevada Department of Transportation (NDOT). The proposed amendment does not require additional service.

Compatible Land Uses

In determining compatibility with surrounding land uses, staff reviewed the Land Use Compatibility Matrix with the proposed Regulatory Zone. The compatibility matrix is found in the Land Use and Transportation Element in Volume One of the Washoe County Master Plan. The compatibility between the proposed and existing adjacent regulatory zones is captured in the table below.

Compatibility Rating of Proposed Regulatory Zone with Existing Regulatory Zones on Adjacent Parcels

Proposed Regulatory Zone	Existing Adjacent Regulatory Zone	Compatibility Rating
Low Density Suburban (LDS)	Low Density Suburban (LDS)	High
	Medium Density Suburban (MDS)	High

High Compatibility: Little or no screening or buffering necessary.

Citizen Advisory Board (CAB)

The proposed amendment was submitted to the Incline Village/Crystal Bay Citizen Advisory Board (CAB) and was discussed during the March 5, 2018 meeting. The CAB recommended approval on a 5 to one vote (Mike Sullivan opposed). The draft minutes of the meeting are attached.

- Is this spot zoning?
- Other properties have requested accessory dwellings but have been denied.
- Is a second meter required?

Staff Comments:

- This is not spot zoning, the propose amendment will shift the boundary of the LDS zone. The properties immediately to the east are also LDS.
- Accessory dwellings are permitted per Washoe County Code. TRPA regulations require a minimum of one acre for an accessory dwelling. The property in Mill Creek was less than one acre. The property in Crystal Bay was approved for an accessory dwelling.
- Incline Village General Improvement District determines when a second meter is required.

Public Notice

Notice for Regulatory Zone amendments must be given in accordance with the provisions of Nevada Revised Statutes 278.260, as amended.

Owners of all real property to be noticed are owners identified on the latest County Assessor's ownership maps and records. Such notice is complied with when notice is sent to the last known addresses of such real property owners as identified in the latest County Assessor's records. Any person who attends the public hearing is considered to be legally noticed unless those persons can provide evidence that they were not notified according to the provisions of Section 110.821.20 of the Washoe County Development Code.

A minimum of 30 property owners within 750 feet of the area to which the proposed amendment pertains must be noticed by mail at least 10 days before the public hearing date. Notice must also be given in a newspaper of general circulation within Washoe County at least 10 days before the public hearing date.

Noticing for this proposal: 76 property owners within 750 feet of the subject parcel(s) were noticed by mail not less than 10 days before today's public hearing.

Agency Comments

The proposed amendment was submitted to the following agencies for review and comment.

- Community Services Department
 - o Planning and Building Section, GIS
 - o Engineering and Capital Projects, Land Development
- Regional Transportation Commission
- Washoe-Storey Conservation District
- Incline Village General Improvement District
- North Lake Tahoe Fire Protection District
- Tahoe Regional Planning Agency

No agencies provided comment or concerns regarding this application.

Staff Comment on Required Findings

WCC Section 110.821.15 of Article 821, *Amendment of Regulatory Zone*, requires that all of the following findings be made to the satisfaction of the Washoe County Planning Commission before recommending adoption to the Board of County Commissioners. Staff has completed an analysis of the Regulatory Zone Amendment application and has determined that the proposal is in compliance with the required findings as follows.

1. <u>Consistency with the Master Plan.</u> The proposed amendment is in substantial compliance with the policies and action programs of the Master Plan.

<u>Staff Comment:</u> The master plan designation on both parcels is Suburban Residential. The proposed regulatory zone amendment to Low Density Suburban is compatible with the master plan designation

2. <u>Compatible Land Use.</u> The proposed amendment will not result in land uses which are incompatible with (existing or planned) adjacent land uses, and will not adversely impact the public health, safety or welfare.

<u>Staff Comment:</u> The proposed amendment will prevent both lots from being reduced to less than 35,000 sq. ft. and will not permit uses that are not allowed on adjacent properties. The amendment does not adversely impact the public.

3. <u>Response to Change Conditions; more desirable use</u>. The proposed amendment identifies and responds to changed conditions or further studies that have occurred since the plan was adopted by the Board of County Commissioners, and the requested amendment represents a more desirable utilization of land.

<u>Staff Comment:</u> The proposed amendment will permit the applicant to develop his property in a manner similar to other properties of the similar size.

4. <u>Availability of Facilities.</u> There are or are planned to be adequate transportation, recreation, utility, and other facilities to accommodate the uses and densities permitted by the proposed amendment.

Staff Comment: The property has all necessary services and utilities.

5. <u>No Adverse Effects.</u> The proposed amendment will not adversely affect the implementation of the policies and action programs of the Washoe County Master Plan.

<u>Staff Comment:</u> The proposed amendment will not adversely impact any polices or action plans for the Tahoe Area Plan, or Washoe County Master Plan.

6. <u>Desired Pattern of Growth.</u> The proposed amendment will promote the desired pattern for the orderly physical growth of the County and guides development of the County based on the projected population growth with the least amount of natural resource impairment and the efficient expenditure of funds for public services.

<u>Staff Comment:</u> The Tahoe Regional Plan (TRPA) controls growth by regulating the number of residential units permitted within the basin. The proposed amendment does not allow additional units beyond the TRPA limit.

7. <u>Effect on a Military Installation when a Military Installation is required to be noticed.</u> The proposed amendment will not affect the location, purpose and mission of the of a military installation.

<u>Staff Comment:</u> There are no military installations within the required noticing area; therefore this finding does not have to be made.

Recommendation

Those agencies which reviewed the application provided stated that the proposed amendment had no effect on their agency. Therefore, after a thorough analysis and review, it is recommended that the proposed Regulatory Zone Amendment be recommended for adoption to the Board of County Commissioners. The following motion is provided for your consideration:

<u>Motion</u>

I move that after giving reasoned consideration to the information contained in the staff report and information received during the public hearing, the Planning Commission recommends adoption of the proposed Regulatory Zone Amendment Case Number WRZA18-0003 and the proposed Tahoe Regulatory Zone Map having made all of the following findings in accordance with Washoe County Code Section 110.821.15. I further move to certify the resolution and the proposed Regulatory Zone Map as attached to the staff report for submission to the Washoe County Board of County Commissioners and to authorize the chair to sign the resolution on behalf of the Planning Commission.

- 1. <u>Consistency with Master Plan</u>. The proposed amendment is in substantial compliance with the policies and action programs of the Master Plan.
- 2. <u>Compatible Land Uses</u>. The proposed amendment will not result in land uses which are incompatible with (existing or planned) adjacent land uses, and will not adversely impact the public health, safety or welfare.
- 3. <u>Response to Change Conditions; more desirable use</u>. The proposed amendment identifies and responds to changed conditions or further studies that have occurred since the plan was adopted by the Board of County Commissioners, and the requested amendment represents a more desirable utilization of land.
- 4. <u>Availability of Facilities</u>. There are or are planned to be adequate transportation, recreation, utility and other facilities to accommodate the uses and densities permitted by the proposed amendment.
- 5. <u>No Adverse Effects</u>. The proposed amendment will not adversely affect the implementation of the policies and action programs of the Washoe County Master Plan.
- 6. <u>Desired Pattern of Growth</u>. The proposed amendment will promote the desired pattern for the orderly physical growth of the County and guides development of the County based on the projected population growth with the least amount of natural resource impairment and the efficient expenditure of funds for public services.

Appeal Process

Planning Commission action will be effective 10 calendar days after the written decision is filed with the Secretary to the Planning Commission and mailed to the original applicant, unless the action is appealed to the Washoe County Board of County Commissioners, in which case the outcome of the appeal shall be determined by the Washoe County Board of County Commissioners. Any appeal must be filed in writing with the Planning and Building Division within 10 calendar days from the date the written decision is filed with the Secretary to the Planning Commission and mailed to the original applicant.

Applicant:	Coches, LLC and Tower, LLC, Duane E. Andrews, Managing Member, 11350 Lakeshore Boulevard, Incline Village, NV 89451
Property Owner:	Coches, LLC and Tower, LLC
Consultant:	Kevin Agan, Agan Consulting Corporation, office@aganconsulting.com



RESOLUTION OF THE WASHOE COUNTY PLANNING COMMISSION

RECOMMENDING ADOPTION OF REGULATORY ZONE AMENDMENT CASE NUMBER WRZA18-0003 AND THE AMENDED TAHOE REGULATORY ZONE MAP CHANGING THE REGULATORY ZONE FROM MEDIUM DENSITY SUBURBAN TO LOW DENSITY SUBURBAN ON TWO PARCELS LOCATED AT 1131 AND 1135 LAKESHORE BOULEVARD (APN'S 130-312-25 AND 130-312-30)

Resolution Number 18-09

Whereas Regulatory Zone Amendment Case Number WRZA18-0003, came before the Washoe County Planning Commission for a duly noticed public hearing on April 3, 2018; and

Whereas the Washoe County Planning Commission heard public comment and input from staff regarding the proposed Regulatory Zone Amendment; and

Whereas the Washoe County Planning Commission has given reasoned consideration to the information it has received regarding the proposed Regulatory Zone Amendment; and

Whereas the Washoe County Planning Commission has made the findings necessary to support adoption of this proposed Regulatory Zone Amendment as set forth in NRS Chapter 278 and Washoe County Code Chapter 110, Article 821, Amendment of Regulatory Zone;

Whereas the proposed Regulatory Zone Amendment shall be recommended for adoption by the Washoe County Board of County Commissioners; and

Whereas, pursuant to Washoe County Code Section 110.821.15(d), in making this recommendation, the Washoe County Planning Commission finds that this proposed Regulatory Zone Amendment satisfies the following findings:

- 1. <u>Consistency with Master Plan.</u> The proposed amendment is in substantial compliance with the policies and action programs of the Master Plan;
- <u>Compatible Land Uses.</u> The proposed amendment will provide for land uses compatible with (existing or planned) adjacent land uses, and will not adversely impact the public health, safety or welfare;
- 3. <u>Response to Change Conditions; more desirable use.</u> The proposed amendment responds to changed conditions or further studies that have occurred since the plan was adopted by the Board of County Commissioners, and the requested amendment represents a more desirable utilization of land;
- 4. <u>Availability of Facilities.</u> There are or are planned to be adequate transportation, recreation, utility, and other facilities to accommodate the uses and densities permitted by the proposed amendment;

- 5. <u>No Adverse Effects.</u> The proposed amendment will not adversely effect the implementation of the policies and action programs of the Washoe County Master Plan,
- 6. <u>Desired Pattern of Growth.</u> The proposed amendment will promote the desired pattern for the orderly physical growth of the County and guides development of the County based on the projected population growth with the least amount of natural resource impairment and the efficient expenditure of funds for public services; and

Now, therefore, be it resolved that the Washoe County Planning Commission does hereby recommend adoption of Regulatory Zone Amendment Case Number WRZA18-0003 and the amended Tahoe Regulatory Zone Map included as Exhibit A-1 to this resolution to the Washoe County Board of County Commissioners.

ADOPTED on April 3, 2018.

WASHOE COUNTY PLANNING COMMISSION

ATTEST:

Trevor Lloyd, Secretary

Sarah Chvilicek, Chair

Attachment: Exhibit A-1 – Tahoe Regulatory Zone Map

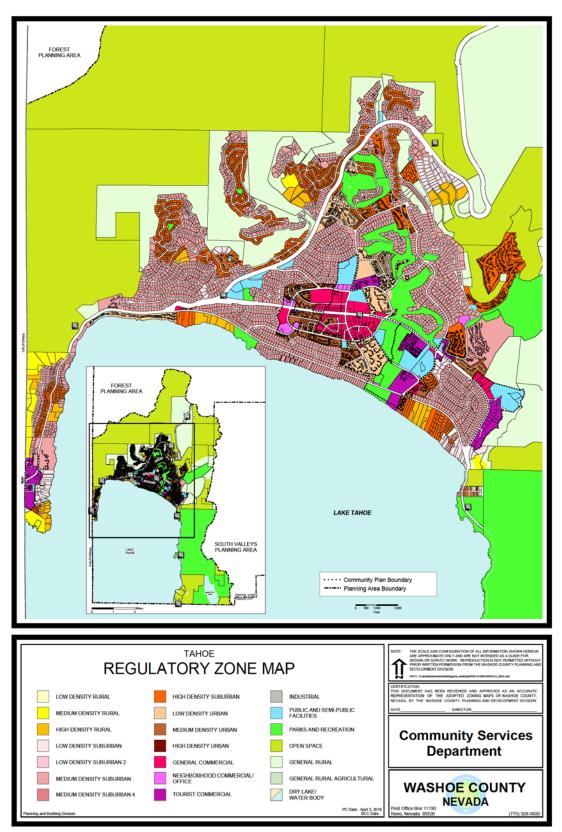


Exhibit A-1, WRZA18-0003



Incline Village Crystal Bay Citizens Advisory Board

DRAFT: Approval of these draft minutes, or any changes to the draft minutes, will be reflected in writing in the next meeting minutes and/or in the minutes of any future meeting where changes to these minutes are approved by the CAB.

Minutes of the Incline Village Crystal Bay Citizens Advisory Board meeting held at Incline Village General Improvement District, 893 Southwood Blvd, Incline Village, NV 89451 on March 5, 2018, 5:30 P.M.

1. *CALL TO ORDER/ PLEDGE OF ALLEGIANCE – Pete Todoroff called the meeting to order at 5:30 P.M.

2. *ROLL CALL/DETERMINATION OF A QUORUM - Tom Cardinale, Judy Miller, Andrew (Andy) Wolf, Mike Sullivan (Alternate for Gerry Eick), Pete Todoroff, Kevin Lyons. A quorum was determined.

Absent: Gerry Eick (excused).

3. *PUBLIC COMMENT -

Heidi Howe, retired Captain from Washoe County Sheriff, said she is hosting a reverse town hall meeting on March 13, 6-7:30 p.m. in the IVGID Boardroom to meet, listen, and learn about the community's issues and concerns.

4. APPROVAL OF AGENDA FOR THE MEETING OF MARCH 5, 2018 – Kevin Lyons moved to approve the agenda. Andy Wolf seconded the motion to approve the agenda. Motion carried unanimously.

5. APPROVAL OF THE MINUTES FOR THE MEETING OF SEPTEMBER 25, 2017 – Andy Wolf moved to approve the minutes of **SEPTEMBER 25, 2017**. Tom Cardinale seconded the motion to approve the minutes of **SEPTEMBER 25, 2017**. The motion carried unanimously.

6.*PUBLIC OFFICIAL REPORTS

A.*Washoe County Commission Update — Commissioner Berkbigler was not present at the meeting. She can be reached at (775) 328-2005 or via email at mberkbigler@washoecounty.us.

7. DEVELOPMENT PROJECTS – The project description is provided below with links to the application or you may visit the Planning and Building Division website and select the Application Submittals page: https://www.washoecounty.us/csd/planning and development/index.php

7.A Administrative Permit Case Number WADMIN18-0002 (Incline Village Fine Art Festival) — Request for community feedback, discussion and possible action to forward community and Citizen Advisory Board comments to Washoe County staff on a request for an outdoor community event in the Parks and Recreation (PR) zoning district. The proposed outdoor community event would occur at Preston Field on August 10-12, 2018 from 10:00 a.m. to 5:00 p.m.

- Applicant/ Property Owner: CWB Events, LLC/ Incline Village General Improvement District
- Location: 700 Tahoe Blvd, Incline Village (Preston Field)
- Assessor's Parcel Number: 124-032-33
- Staff: Chris Bronczyk, Planner, 775-328-3612, cbronczyk@washoecounty.us Reviewing Body: Tentatively scheduled for Board of Adjustment, April 5, 2018.

MOTION: Andy Wolf moved to recommend approval of the WADMIN18-0002 for the Incline Village Fine Art Festival. Kevin Lyons seconded the motion. Motion carried unanimously.

7.B. Special Use Permit Case Number WSUP18-0002 (Rutz Residence Grading) – Request for community feedback, discussion and possible action to forward community and Citizen Advisory Board comments to Washoe County staff on a request for a special use permit to permit Major Grading, totaling approximately 188 cubic yards of excavation, to facilitate construction of a driveway to access one dwelling, that traverses a natural slope of 30% or greater. Grading for any driveway or road that traverses a lope of 30% or greater is Major Grading in accordance with the Washoe County Code Section 110.438.35(a)(3).

- Applicant/ Property Owner: Brandon Mitchell/ David and Tammy Rutz
- Location: 786 Randall Ave., at the northwest corner of Randall and Gerladine
- Assessor's Parcel Number: 125-251-08
- Staff: Roger Pelham, Senior Planner, 775-328-3622, rpelham@washoecounty.us
- Reviewing Body: Tentatively scheduled for Board of Adjustment, April 5, 2018.

Brandon Mitchell, project architect, gave a brief overview of the request:

Property currently has a steep and inaccessible driveway. Proposing to demolish existing driveway and install new driveway. He showed pictures of the existing driveway. The current driveway would be difficult for emergency vehicles. They are requesting a Special Use Permit for grading of the driveway. Coverage is required; depth and height limit is accepted by Washoe County.

RogerPelham, Washoe County Planning and Building planner said traversing a slope more than 30% triggers a major grading requirement for a Special Uses Permit. The current driveway goes across the side hill.

Judy Miller asked if a soils report was conducted. Brandon said TRPA has the soil mapped for the location.

MOTION: Andy Wolf recommend approval for case WSUP18-002, Rutz Residence Grading. Judy Miller seconded the motion. Motion passed unanimously.

7.C. Regulatory Zone Amendment Case Number WRZA18-0003 (Coches/Towers) – Request for community feedback, discussion and possible action to forward community and Citizen Advisory Board comments to Washoe County staff on a request for a regulatory zone amendment for parcels at 1131 and 1135 Lakeshore Boulevard. The current zoning is Medium Density Suburban (MDS, typically three units per acre) and the requested zoning is Low Density Suburban (LDS, typically one unit per acre).

- Applicant/ Property Owner: Coches, LLC and Tower, LLC
- Location: 1135 Lakeshore Blvd. Incline Village
- Assessor's Parcel Numbers: 130-312-25 and 130-312-30
- Staff: Eva Krause, Planner, 775-328-3628, ekrause@washoecounty.us
- Reviewing Body: Tentatively scheduled for Planning Commission, April 3, 2018.

Roger Pelham said the request is to down zone from Medium Density Suburban (MDS) zoning to Low Density Suburban (LDS) zoning. Both parcels are within 1 acre which is more consistent with LDS. The second dwelling on MDS zoned property is limited to 800 sq ft. With LDS zoning, it allows you to go to 1,500 sq ft. for an accessory dwelling. A board member asked for clarification between the different zoning types. Roger said there are other aspects such as density, uses, setbacks that are different from LDS to MDS. The secondary dwelling, accessory dwelling unit is the key aspect to this project.

Tom Cardinale said there was a similar request for a project in Mill Creek but it was denied. Pete Todoroff said there is a property in Crystal Bay that wanted to build a second dwelling, but the neighbors fought it.

Andy Wolf asked about spot zoning. Roger said this isn't spot zoning; this would shift the boundary. Properties on the east are low density suburban zoning.

Andy Wolf asked about allowable zoning use to allow accessory dwelling with TRPA. Roger said they have to get approval.

Judy Miller asked about second meter required. Roger said he wasn't sure of those requirements.

MOTION: Judy Miller moved to recommend approval of WRZA18-0003, Coches/Towers. Pete Todoroff seconded the motion. Mike Sullivan opposed. Motion carries 5 in favor to 1 opposed.

8. *CHAIRMAN/BOARD MEMBER ITEMS- This item is limited to announcements by CAB members.

Judy Miller spoke about pathways and snow removal. Pete Todoroff said Washoe County sent an update stating the paths are last priority for snow removal.

Kevin Lyons said he would like to have a discussion item on the next agenda about the agenda. We haven't had a workshop.

Tom Dolan spoke about a road section by the old elementary and by the court house; he said it's maintained by Nevada Roads. There is an easement managed by State roads/highways. There is a major bus stop by the driveway of Toepa. He said that area needs to be identified and maintained.

Mike Sullivan said he was concerned the County representatives are present at the meetings anymore. People use to get their issues and concerns answered when the representatives attended the meetings.

Pete Todoroff said the next Community Forum is March 16, 9am at the Incline Village Library. Sara Schmitz said not everyone can make 9am meetings. She said we are serviced by the County and IVGID. We need to have an opportunity to give feedback on County related topics. Andy Wolf said the CAB meetings are now for development projects only, not community updates.

Pete Todoroff said there are complaints about 570 Tyner's construction. There are metal poles and dumpsters.

Pete Todoroff said the representatives were at the Trustees' Open House at the Chateau last week. He asked Sarah Tone about the Senior Center, and she said it's ready to use for playing cards.

Judy Miller spoke about the recent retirement of a Washoe County staff member who was a plan checker in the Buildings department for Washoe County and TRPA. Pete Todoroff said a local person will be conducting plan checking for TRPA.

Mike Sullivan said he remembers when we use to have a packed house back when the previous commissioners use to attend all the time. It's sad that what this meeting has become.

CAB membes agreed that they are upset with current CAB meeting format; their role has been reduced and there are less updates from the County.

9. *PUBLIC COMMENT – Limited to no more than three (3) minutes. Anyone may speak pertaining to any matter either on or off the agenda. The public are requested to submit a Request to Speak form to the Board Chairman. Comments are to be addressed to the Board as a whole.

Sara Schmitz said she was concerned that the walking paths aren't being plowed after the snow storms. It's dangerous. The paths are priority for safety and keep pedestrians off the roadway. Washoe County said IVGID has expanded paths and it's not the County's responsibilities to clear. She said she would like to see someone to take up the cause.

Tom Cardinale said it's a shame that the walking trails by the college aren't cleared. Kids are walking in the roads, forcing drivers to go into the other lane.

Steve Dolan said he was surprised to see the CAB scoped narrowed. He said he would like to see improvements by the three entities who maintain the roads and pathways.

Sherman Boxx, candidate for Washoe County Sheriff, said the staff recommended the CAB changes. He said Pete's forum doesn't have to follow Open Meeting Law but he keeps to a good format. Mr. Boxx encouraged everyone to voice their concern about the narrow CAB scope.

ADJOURNMENT- Meeting adjourned at 6:22 p.m.

Number of CAB members present: 6 Number of Public Present: 16 Presence of Elected Officials: 0 Number of staff present: 2 Submitted By: Misty Moga

AGAN CONSULTING CORPORATION

February 14, 2018

Ms. Eva M. Krause, Senior Planner Community Services Department Post Office Box 11130 Reno, NV 89520

Subject: Regulatory Zone Amendment Request – Coches/Tower Properties 1131/1135 Lakeshore Boulevard, Incline Village, Nevada Washoe County APN: 130-312-28, 30

Dear Eva,

As discussed, please find attached the following documentation to request a Regulatory Zone Amendment from Medium Density Suburban (MDS) to Low Density Suburban (LDS) for the above-referenced acreage properties:

- Completed Washoe County Development Application (with signed/notarized owner affidavits for both properties;
- Washoe County Property Tax Payment Confirmation;
- \$3,399.46 Regulatory Zone Amendment Filing Fee;
- 2018 Site Mapping Agency (Permitted Conditions);
- Current Washoe County Assessor Parcel Mapping;
- Preliminary Title Reports (both properties); and
- Digital File (Flash Drive)

Please note, this regulatory zone amendment request does not expect to generate 80 or more weekday peak hour trips and we confirmed these properties are not located in a Washoe County Special Area besides being located within the Lake Tahoe Basin.

Ms. Eva M. Krause, Senior Planner Community Services Department February 14, 2018 Page 2

We hope the attached information allows you to process this zone amendment for approval as soon as practical. Should you have any comments or questions, please feel free to contact me directly at <u>kevin@aganconsulting.com</u>. Thank you.

Sincerely yours,

Kevin M. Agan Principal Consultant

KMA: Attachments

Community Services Department

Planning and Building

REGULATORY ZONE AMENDMENT APPLICATION



Community Services Department Planning and Building 1001 E. Ninth St., Bldg. A Reno, NV 89520

Telephone: 775.328.6100

Washoe County Development Application

Your entire application is a public record. If you have a concern about releasing personal information, please contact Planning and Building staff at 775.328.6100.

Project Information	S	Staff Assigned Case No.:					
Project Name: Coches, LLC	& Tower, LLC Reg	ulatory Zone Amendment Req	uest				
Project Request subject	t properties to be re	ezoned from MDS to LDS, cor d to the east of these subject	nsistent with				
Project Address: 1131 & 1135	5 Lakeshore Boulev	vard, Incline Village, Nevada					
Project Area (acres or square fe	et): 151,952 SF or	3.49 acres (both parcels com	bined)				
Project Location (with point of re	eference to major cross	streets AND area locator):					
Eastern segment of Lakesho	ore Boulevard, Tran	nway Road is at intersection.					
Assessor's Parcel No.(s):	Parcel Acreage:	Assessor's Parcel No.(s):	Parcel Acreage:				
130-312-25	69,112 SF						
130-312-30	82,840 SF						
Section(s)/Township/Range:							
125. 120		s associated with this applicat	ion:				
Case No.(s). WBLD16-1702	& WBLD17-10168	5 (Active Building Permits)	n				
Applicant Inf	ormation (attach	additional sheets if necess	ary)				
Property Owner: Coches, LL	C & Tower, LLC	Professional Consultant:					
Name: Duane E. Andrews, M	lanaging Member	Name: Agan Consulting Corp	ooration				
Address: 1135 Lakeshore Bo	ulevard	Address: Post Office Box 918	0				
Incline Village, NV	Zip: 89451	Incline Village, NV Zip: 89450					
Phone:	Fax:	Phone: 775-832-9300 Fax: 775-832-9301					
Email:		Email: office@aganconsulting	g.com				
Cell:	Other:	Cell:	Other:				
Contact Person:		Contact Person: Kevin M. Agan, Principal					
Applicant/Developer:		Other Persons to be Contacted:					
Name:		Name:					
Address:		Address:					
	Zip:		Zip:				
Phone:	Fax:		Fax:				
Email:		Email:					
Cell:	Other:	Cell:	Other:				
Contact Person:		Contact Person:					
	For Office	Use Only					
Date Received:	Initial:	Planning Area:					
County Commission District:		Master Plan Designation(s):					
CAB(s):		Regulatory Zoning(s):					

Property Owner Affidavit

Coches, Limited Liability Company Applicant Name: Andrews Family Trust, Managing Member

The receipt of this application at the time of submittal does not guarantee the application complies with all requirements of the Washoe County Development Code, the Washoe County Master Plan or the applicable area plan, the applicable regulatory zoning, or that the application is deemed complete and will be processed.

STATE OF NEVADA

COUNTY OF WASHOE

Duane E. Andrews, Trustee/Andrews Family Trust

(please print name)

being duly sworn, depose and say that I am the owner* of the property or properties involved in this application as listed below and that the foregoing statements and answers herein contained and the information herewith submitted are in all respects complete, true, and correct to the best of my knowledge and belief. I understand that no assurance or guarantee can be given by members of Planning and Building.

(A separate Affidavit must be provided by each property owner named in the title report.)

Assessor Parcel Number(s): 130-312-25

Printed Name Duane E. Andrews, Trustee

Signed

Address 1131 Lakeshore Boulevard

Incline Village, NV 89451

(Notary Stamp)

TACHED

Notary Public in and for said county and state

Subscribed and sworn to before me this

My commission expires:

day of

*Owner refers to the following: (Please mark appropriate box.)

- Owner
- Corporate Officer/Partner (Provide copy of record document indicating authority to sign.)
- Dever of Attorney (Provide copy of Power of Attorney.)
- Owner Agent (Provide notarized letter from property owner giving legal authority to agent.)
- Property Agent (Provide copy of record document indicating authority to sign.)
- Letter from Government Agency with Stewardship

CALIFORNIA JURAT WITH AFFIANT STATEMENT

GOVERNMENT CODE § 8202

See Attached Document (Notary to cross out lines 1–6 below)

□ See Statement Below (Lines 1–6 to be completed only by document signer[s], *not* Notary) × × × × × × ×

Signature of Document Signer No. 1

Signature of Document Signer No. 2 (if any)

A notary public or other officer completing this certificate verifies only the identity of the individual who signed the document to which this certificate is attached, and not the truthfulness, accuracy, or validity of that document.

State of California County of ______

	AMANDA E. SERNA
1 TA	Notary Public - California
1000.0	Nevada County
Retary	Commission # 2148241
	My Comm. Expires Apr 2, 2020

Subscribed and sworn to (or affirmed) before me

on this <u>13</u> day of <u>February</u>, 20<u>8</u>, Date Month Year by E. Andrewis Durne (1) (and (2)_____), Name(s) of Signer(s)

proved to me on the basis of satisfactory evidence to be the person(s) who appeared before me.

Amanda Signature

Signature of Notary Public

Seal Place Notary Seal Above

OPTIONAL -

Though this section is optional, completing this information can deter alteration of the document or fraudulent reattachment of this form to an unintended document.

Description of Attached Document

Title or Type of Docume	ent:	Document Date:	
Number of Pages:	_ Signer(s) Other Than Named Above:		
©2014 National Notary Ass	ociation • www.NationalNotary.org • 1-800-US	S NOTARY (1-800-876-6827)	Item #5910

WRZA18-0003 EXHIBIT C

Property Owner Affidavit

Tower, Limited Liability Company Applicant Name: Andrews Family Trust, Managing Member

The receipt of this application at the time of submittal does not guarantee the application complies with all requirements of the Washoe County Development Code, the Washoe County Master Plan or the applicable area plan, the applicable regulatory zoning, or that the application is deemed complete and will be processed.

STATE OF NEVADA

COUNTY OF WASHOE

Duane E. Andrews, Trustee/Andrews Family Trust

(please print name)

being duly sworn, depose and say that I am the owner* of the property or properties involved in this application as listed below and that the foregoing statements and answers herein contained and the information herewith submitted are in all respects complete, true, and correct to the best of my knowledge and belief. I understand that no assurance or guarantee can be given by members of Planning and Building.

(A separate Affidavit must be provided by each property owner named in the title report.)

Assessor Parcel Number(s): 130-312-30

Printed Name Duane E. Andrews, Trustee

Signed

Address 1135 Lakeshore Boulevard

Incline Village, NV 89451

Subscribed and sworn to before me this _____ day of _____, ____.

(Notary Stamp)

SEE TACHED

Notary Public in and for said county and state

My commission expires:

*Owner refers to the following: (Rlease mark appropriate box.)

- Owner
- Corporate Officer/Partner (Provide copy of record document indicating authority to sign.)
- Dever of Attorney (Provide copy of Power of Attorney.)
- Owner Agent (Provide notarized letter from property owner giving legal authority to agent.)
- Property Agent (Provide copy of record document indicating authority to sign.)
- Letter from Government Agency with Stewardship

CALIFORNIA JURAT WITH AFFIANT STATEMENT

GOVERNMENT CODE § 8202

XSee Attached Document (Notary to cross out lines 1–6 below) See Statement Below (Lines 1-6 to be completed only by document signer[s], not Notary)

X			_						1 a a							
×																
×																
X																
×																
X								_		 						

Signature of Document Signer No. 1

Signature of Document Signer No. 2 (if any)

A notary public or other officer completing this certificate verifies only the identity of the individual who signed the document to which this certificate is attached, and not the truthfulness, accuracy, or validity of that document.

State of California County of Nevada

AR AN	AMANDA E. SERNA
C-10	Notary Public - California
192	Nevada County
THE A	Commission # 2148241
	My Comm. Expires Apr 2, 2020

Subscribed and sworn to (or affirmed) before me

on this <u>13</u> day of <u>February</u> 20<u>18</u> by <u>Date</u> <u>Month</u> Year by (1) DUZNEEAndrews (and (2)______), Name(s) of Signer(s)

proved to me on the basis of satisfactory evidence to be the person(s) who appeared before me.

Signature_Amanda & Serra

Signature of Notary Public

Seal Place Notary Seal Above

OPTIONAL -

Though this section is optional, completing this information can deter alteration of the document or fraudulent reattachment of this form to an unintended document.

Description of Attached Document

Title or Type of Document: _	Document Date:
Number of Pages: Sig	ner(s) Other Than Named Above:
x2000000000000000000000000000000000000	<u>₩₽₩₽₩₽₩₽₩₽₩₽₩₽₩₽₩₽₩₽₩₽₩₽₩₽₩₽₩₽₩₽₩₽₩₽₩₽</u>

CECECCC ©2014 National Notary Association • www.NationalNotary.org • 1-800-US NOTARY (1-800-876-6827) Item #5910

Regulatory Zone Amendment Supplemental Information

(All required information may be separately attached)

Chapter 110 of the Washoe County Code is commonly known as the Development Code. Specific references to Regulatory Zone amendments may be found in Article 821, Amendment of Regulatory Zone.

Please complete this questionnaire to ensure consistent review of your request to amend the Washoe County Zoning Map. Please provide a brief explanation to all questions answered in the affirmative.

1. Please describe the Regulatory Zone amendment request:

Request rezone of subject acreage parcels from MDS to LDS zoning to be consistent and allow similar or same allowable/permissible uses with adjacent LDS zoning of acreage properties to the east of the subject properties.

- 2. List the Following information regarding the property subject to the Regulatory Zone Amendment.
 - a. What is the location (address, assessor's parcel number or distance and direction from nearest intersection)?

Subject acreage properties are due south of the intersection of Lakeshore Boulevard and Tramway road within the eastern portion of the Incline Village, Nevada community.

APN of Parcel	Master Plan Designation	Current Zoning	Existing Acres	Proposed Zoning	Proposed Acres
130-312-25	SR	MDS	1.59	LDS	1.59
130-312-30	SR	MDS	1.90	LDS	1.90

b. Please list the following (attach additional sheet if necessary):

c. What are the regulatory zone designations of adjacent parcels?

	Zoning	Use (residential, vacant, commercial, etc,)
North	MDS	Residential
South	MDS	Residential
East	LDS	Acreage Residential
West	MDS	Residential

3. Describe the existing conditions and uses located at the site or in the vicinity (i.e. vacant land, roadways, easements, buildings, etc.):

APN: 130-312-25 Consists of an existing large single family residence.

APN: 130-312-30 Consists of a large single family residence with accessory building under construction.

Adjacent properties consists of large and medium sized single-family residences, some with accessory structures.

 Describe the natural resources associated with the site under consideration. Your description should include resource characteristics such as water bodies, vegetation, topography, minerals, soils and wildlife habitat.

Gently sloping terrain with forest canopy between Lakeshore Boulevard and Lake Tahoe. Most properties are developed with residential uses and manicured landscaping.

5. Does the property contain development constraints such as floodplain or floodways, wetlands, slopes or hillsides in excess of 15%, geologic hazards such as active faults, significant hydrologic resources or major drainages or prime farmland?

Yes	No No

Evn	ana	lion
Exp	alla	uon.

Please refer to attached site mapping for reference.

6. Please describe whether any archaeological, historic, cultural, or scenic resources are in the vicinity or associated with the proposed amendment:

Yes	No No

Explanation:

No known resources have been identified as being impacted for these subject properties via recent agency permit actions. Appropriate scenic mitigation has been provided for buildings visible from the lake that are presently under construction on APN: 130-312-30 via recent permit actions.

7. Do you own sufficient water rights to accommodate the proposed amendment? (Amendment requests in some groundwater hydrographic basins [e.g. Cold Springs, Warm Springs, etc.] require proof of water rights be submitted with applications. Please provide copies of all water rights documents, including chain of title to the original water right holder.)

If yes, please identify the following quantities and documentation numbers relative to the water rights:

a. Permit #	acre-feet per year	
b. Certificate #	acre-feet per year	
c. Surface Claim #	acre-feet per year	
d. Other #	acre-feet per year	

e. Title of those rights (as filed with the State Engineer in the Division of Water Resources of the Department of Conservation and Natural Resources):

Water is provided to subject properties by municipal supplier (Incline Village General Improvement District).

f. If the proposed amendment involves an intensification of land use, please identify how sufficient water rights will be available to serve the additional development.

Not applicable. Subject properties are presently regulated by municipal supplier (Incline Village General Improvement District).

- 8. Please describe the source and timing of the water facilities necessary to serve the amendment:
 - a. System Type:

Individual wells		
Private water	Provider:	
Public water	Provider:	Incline Village General Improvement District

b. Available:

Now	1-3 years	□ 3-5 years	□ 5+ years	
-----	-----------	-------------	------------	--

c. Is this part of a Washoe County Capital Improvements Program project?

🗆 Yes 📄 No	
------------	--

d. If a public facility is proposed and is currently not listed in the Washoe County Capital Improvements Program and not available, please describe the funding mechanism for ensuring availability of water service:

Not applicable.			
		085	

- 9. What is the nature and timing of sewer services necessary to accommodate the proposed amendment?
 - a. System Type:

Individual septic		1
Public system	Provider:	Incline Village General Improvement District

b. Available:

Now	1-3 years	3-5 years	5+ years	
-----	-----------	-----------	----------	--

c. Is this part of a Washoe County Capital Improvements Program project?

 d. If a public facility is proposed and is currently not listed in the Washoe County Capital Improvements Program and not available, please describe the funding mechanism for ensuring availability of sewer service. If a private system is proposed, please describe the system and the recommended location(s) for the proposed facility.

Not applicable.

10. Please identify the street names and highways near the proposed amendment that will carry traffic to the regional freeway system.

Lakeshore Boulevard, State Route 28, State Route 431, U.S. Highway 50.

11. Will the proposed amendment impact existing or planned transportation systems? (If yes, a traffic report will be required. See attached Traffic Impact Report Guidelines.)

□ Yes	No No	
 	=	

12. Community Services (provided and nearest facility):

a. Fire Station	Incline Village Fire Protection District
b. Health Care Facility	Incline Village Community Hospital
c. Elementary School	Incline Elementary School
d. Middle School	Incline Middle School
e. High School	Incline High School
f. Parks	Incline Village Fitness Trail
g. Library	Incline Village Library
h. Citifare Bus Stop	Tahoe Area Regional Transit

Projects of Regional Significance Information – for Regulatory Zone Amendments

Nevada Revised Statutes 278.026 defines "Projects of Regional Significance". Regulatory Zone amendment requests for properties within the jurisdiction of the Truckee Meadows Regional Planning Commission (TMRPC) must respond to the following questions. A "Yes" answer to any of the following questions may result in the application being referred first to the Truckee Meadows Regional Planning Agency for submission as a project of regional significance. Applicants should consult with County or Regional Planning staff if uncertain about the meaning or applicability of these questions.

1. Will the full development potential of the Regulatory Zone amendment increase employment by not less than 938 employees?

🗆 Yes 🔲 No

2. Will the full development potential of the Regulatory Zone amendment increase housing by 625 or more units?

🗆 Yes 🔲 No

3. Will the full development potential of the Regulatory Zone amendment increase hotel accommodations by 625 or more rooms?

🗆 Yes 🔲 No

4. Will the full development potential of the Regulatory Zone amendment increase sewage by 187,500 gallons or more per day?

	□ Yes	No No
--	-------	-------

5. Will the full development potential of the Regulatory Zone amendment increase water usage by 625 acre-feet or more per year?

Yes	No No	
-----	-------	--

6. Will the full development potential of the Regulatory Zone amendment increase traffic by 6,250 or more average daily trips?

Yes	No No

7. Will the full development potential of the Regulatory Zone amendment increase the student population from kindergarten to 12th grade by 325 students or more?

Yes
 No

Applicant Comments

This page can be used by the applicant to support the regulatory zone amendment request and should address, at a minimum, how one or more of the findings for an amendment is satisfied. (Please refer to Article 821 of the Washoe County Development Code for the list of Findings.)

- 1. Requested Zone Amendment is Consistent with the Washoe County Master Plan (SR Suburban Residential).
- 2. Requested Zone Amendment is compatible and consistent with LDS zoning of abutting and adjacent acreage properties to the east.
- Requested Zone Amendment is a response to a change in conditions. Through the course
 of time, the subject properties have been merged through reversion of acreage actions to
 create the current resultant acreage parcels, consistent with abutting and adjacent
 properties to the east.
- 4. Requested Zone Amendment lowers density and does not detrimentally affect availability of current transportation, recreation, utility, or other facilities.
- 5. Requested Zone Amendment is not expected to adversely effect the implementation of the policies and action programs of the Washoe County Master Plan.
- 6. Requested Zone Amendment will promote desired pattern of growth and avoid spot zoning. The resultant condition would be the migration of the LDS zoning boundary to the west of its present location to encapsulate the subject acreage properties to be consistent with the LDS zoning of the abutting and adjacent acreage parcels located the east.

Washoe County Treasurer Tammi Davis



Washoe County Treasurer P.O. Box 30039, Reno, NV 89520-3039 ph: (775) 328-2510 fax: (775) 328-2500 Email, tax@washoecounty.us

			(Pay Online
	Back to Account	Detail Chai	nge of Address	Print this	Page	No payment due for
Vashoe Co	ounty Parcel Inf	ormation				this account.
P	arcel ID		Status		ast Update	
13	3031225		Active	2/12	/2018 2:06:28 AM	\$0.00
urrent Ov OCHES LLO	C		SITUS: 1131 LAKESH INCLINE VILI			Pay By Check
	HORE BLVD LLAGE, NV 89451		Geo CD:			Please make checks payable to: WASHOE COUNTY TREASURE Mailing Address: P.O. Box 30039
axing bis	trict	Legal De	scription			Reno, NV 89520-3039
wochin 16	Section 23 Lot D		me _UNSPECIFIE	D Range 18 B	lock	Overnight Address: 1001 E. Ninth St., Ste D140
			A reaction of the second s	CANAL CONTRACT BURNING OF DRAFT CONTRACTOR		Reno, NV 89512-2845
ax Bill (C	lick on desired t	ax year for due	dates and furth	er details)		
Tax Year	Net Tax	Total Paid	Penalty/Fees	Interest	Balance Due	
2017	\$39,961.02	\$39,961.02	\$0.00	\$0.00	\$0.00	Payment Inform
2016	\$39,210.17	\$39,210.17	\$0.00	\$0.00	\$0.00	T ayment inform
	\$39,675.05	\$40,071.80	\$0.00	\$0.00	\$0.00	Special Assessm
2015	\$38,509.88	\$38,509.88	\$0.00	\$0.00	\$0.00	District
2015 2014		\$39,014.94	\$0.00	\$0.00	\$0.00	Installment Dat
	\$39,014.94			Total	\$0.00	
2014	\$39,014.94			Total		Martha Marthane
2014	\$39,014.94			Total		
2014 2013	\$39,014.94 t Payment Inform	mation				Assessment Inform

The Washoe County Treasurer's Office makes every effort to produce and publish the most current and accurate information possible. No warranties, expressed or implied, are provided for the data herein, its use, or its interpretation. If you have any questions, please contact us at (775) 328-2510 or tax@washoecounty.us

This site is best viewed using Google Chrome, Internet Explorer 11, Mozilla Firefox or Safari.

Washoe County Treasurer Tammi Davis

C	0	P	Y

Washoe County Treasurer P.O. Box 30039, Reno, NV 89520-3039 ph: (775) 328-2510 fax; (775) 328-2500 Email, tax@washoecounty.us

						Pay Online
	Back to Account	Detail Ch	ange of Address	Print th	is Page	No payment due for
Washoe C	ounty Parcel Inf	ormation				this account.
P	arcel ID	T	Status		Last Update	
13031230			Active	2/3	L2/2018 2:06:28 AM	\$0.00
			SITUS: 1135 LAKESI INCLINE VILI		-	Pay By Check Please make checks payable to: WASHOE COUNTY TREASURER
Taxing Dis	trict		Geo CD:			Mailing Address: P.O. Box 30039
		Legal [Description			Reno, NV 89520-3039
Tax Bill (C			e dates and furth			Reno, NV 89512-2845
Tax Year	Net Tax	Total Paid	Penalty/Fees	Interest	Balance Due	
2017	\$87,467.25	\$87,467.25	\$0.00	\$0.00	\$0.00	
2016	\$71,089.30	\$71,089.30	\$0.00	\$0.00	\$0.00	Payment Information
				Total	\$0.00	- a
						Special Assessment District
	Payment Inform					And the second system and a second second second
reflect t	he correct amoun	t owing. Please line payment is	delinquent, the sea contact our office f available on this sit ice fee does apply f	or the curre	payments are	Installment Date Information

The Washoe County Treasurer's Office makes every effort to produce and publish the most current and accurate information possible. No warranties, expressed or implied, are provided for the data herein, its use, or its interpretation. If you have any questions, please contact us at (775) 328-2510 or tax@washoecounty.us

This site is best viewed using Google Chrome, Internet Explorer 11, Mozilla Firefox or Safari.

	-	PR	ELIMINARY PLANT LEGEND			
SYMBOL	KEY	SCIENTIFIC NAME	COMMON NAME	QIY.	PLANTED SIZE	5-YEAR GROWTH
			TREES			- Chon Chon In
-	PIN JEF	PINUS JEFFREYI	JEFFREY PINE	5	4'W x 16-18T	8W x 18-217
~ CK	POP TRE	POPULUS TREMULOIDES	QUAKING ASPEN	3	B&B, 5'W x 15T	8'W x 20'T
\odot \sim	ACE CIR	ACER CIRCINATUM	VINE MAPLE	6	8&8. 3W x 6T	5'W x 10'T
			SHRUBS			
11 (1)	COR SER	CORNUS SERICEA	RED TWIG DOGWOOD	11	5-GAL 2W x 3T	4W x 6T
*	PIN MUG	PINUS MUGO	MUGO PINE	12	5-GAL 2W X 2T	3W x 3T
()	SAL SCO	SALIX SCOULERIANA	SCOULER WILLOW	3	5-GAL 4W x 5T	4.5W x 4T 5H
0 2	POT FRU	POTENTILLA FRUTICOSA	SHRUBBY CINQUEFOIL	11	5-GAL 3W x 21	5W x 4T
- (+)	SPI DEN	SPIRAEA DENSIFLORA	MOUNTAIN SPIREA	11	5-GAL 2W x 21	3W x 3T. SH
		a Bound on the construction of the second second	PERENNIALS / GROUNDCOVER			011 801. 011
	ARCUVA	ARCTOSTAPHYLOS UVA URSI	BEARBERRY MANZANITA	14	FLATS - 24" O.C.	36W x .5T. SH
5655		PHLOX DIFFUSA	SPREADING PHLOX	41	1 GAL - 24" O.C.	18W x 11
		LINUM LEWISI	BLUE FLAX	43	1 GAL - 24" O.C.	18W x 2T
Θ	SOLCAN	SOLIDAGO CANADENSIS	GOLDENROD	15	1 GAL	12W x 1T
O	RUDLAC	RUDBECKIA LACINIATA	LACE LEAF RUDBECKIA	37	1 GAL	24W x 6T
000	ACH FIL	ACHILLEA FILIPENDULA	YARROW	15	1 GAL	24W x 41
	ACHTOM	ACHILLEA TOMENTOSA	YARROW	23	1 GAL	24W x 51
10		and the second	GRASSES			
i i i	MIS SIN	MISCANTHUS SINENSIS 'GRACILLIMUS'	MAIDEN GRASS	72	5-GAL, 1W x 21	2W x 3.51
	TURF/LAWN	FESTUCA TRACHYPHYLLA	DURAR' HARD FESCUE	332 SF	SOD	TURF
21/5	FES IDA	FESTUCA IDAHOENSIS	IDAHO FESCUE	9	TGAL	18WX11

- QUIRED, NAIL

- APPLY BIOSOL MIX GRANULAR FERTILIZER AT RATE RECOMMENDED.

- LOCATIONS OF EXISTING SITE FEATURES ARE BASED ON ARCHITECTS/ ENGINEER SITE PLAN. LANDSCAPE CONTRACTOR AND/OR OWNER TO VERIFY AND NOTIFI-LANDSCAPE ARCHITECT OF DISCREPANCIES WHICH AFFECT DEIGH OUTCOME.
- 13. SEE IRRIGATION PLAN FOR SLEEVE LOCATIONS.



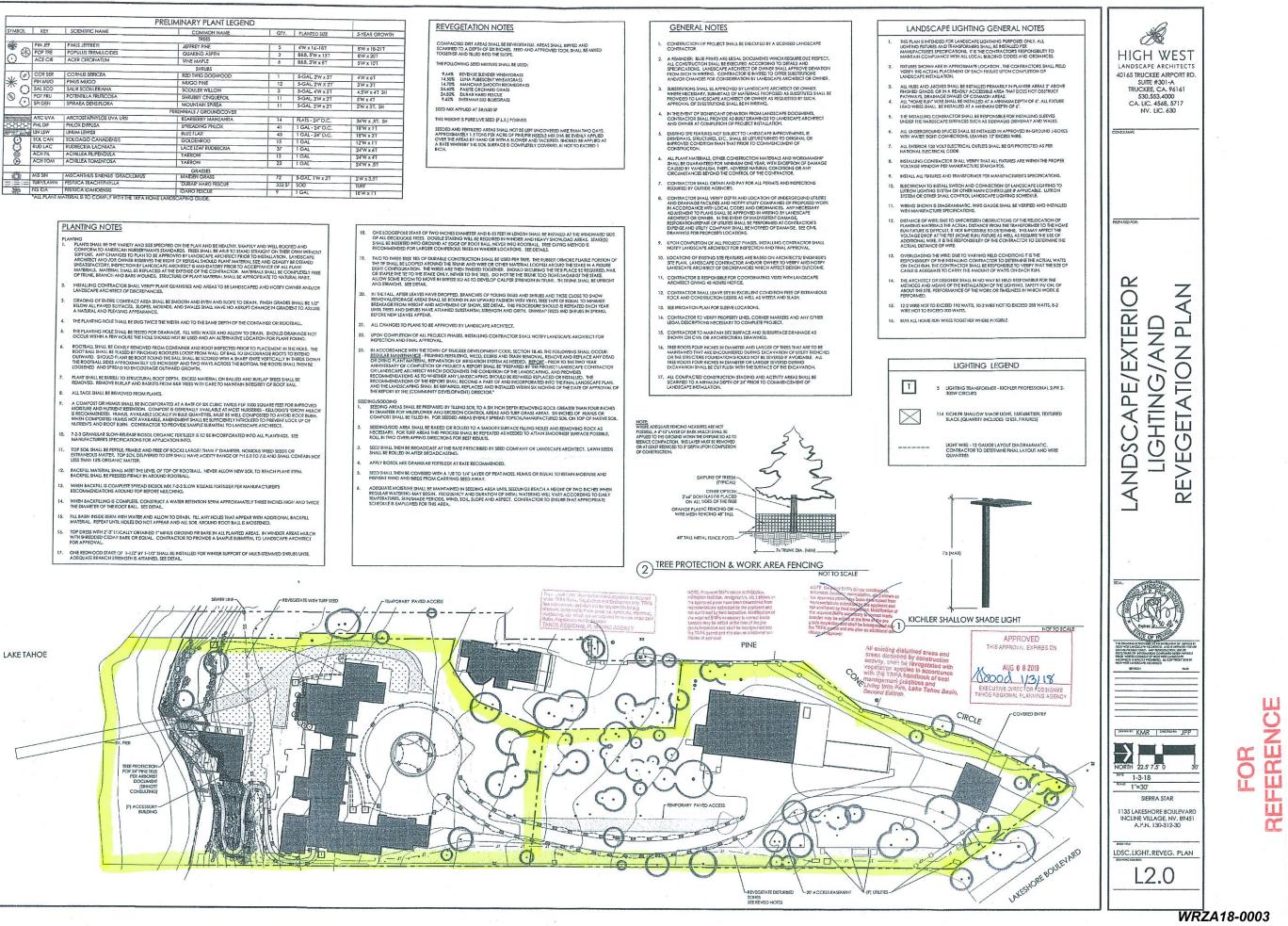


EXHIBIT C

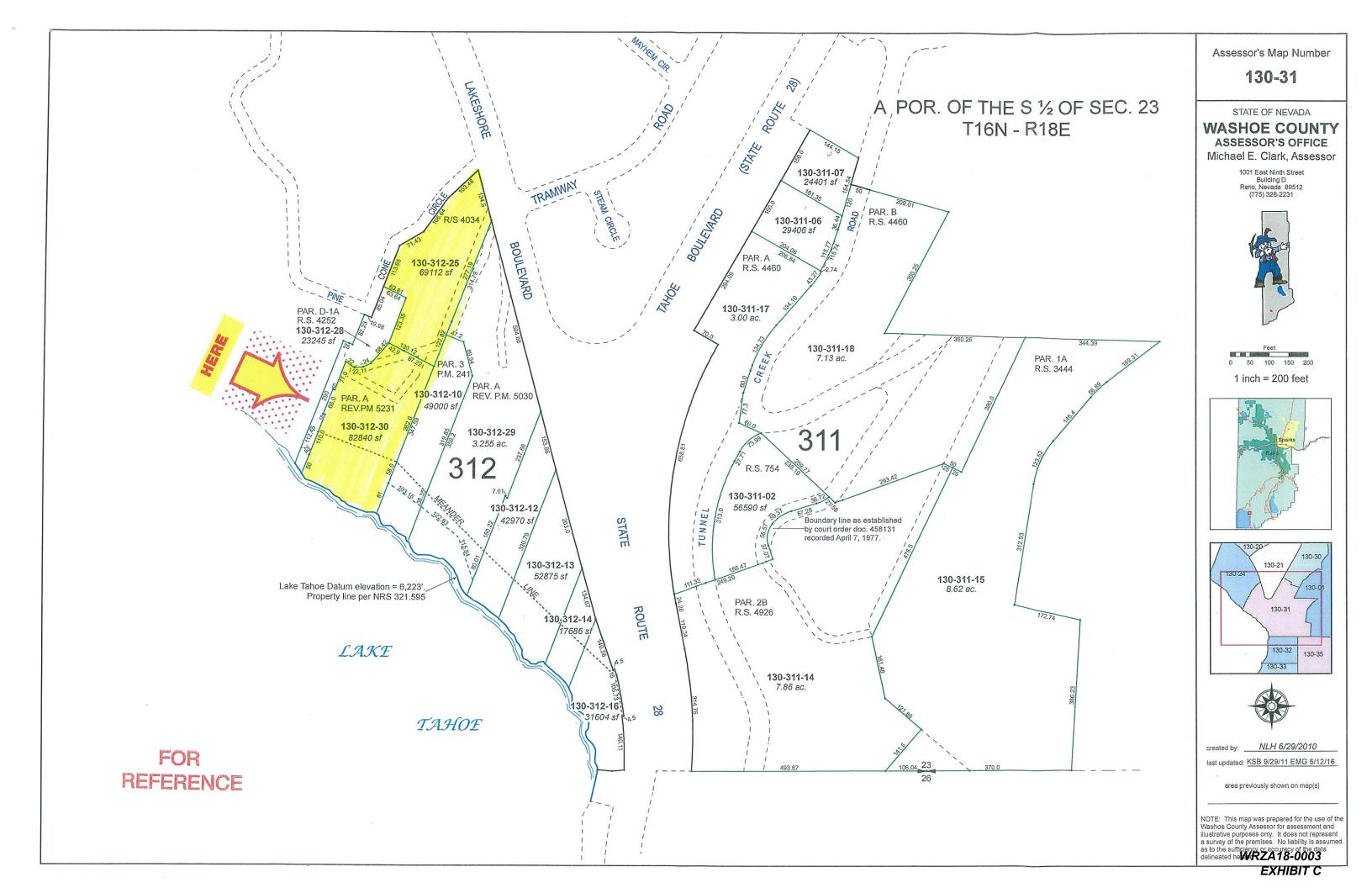
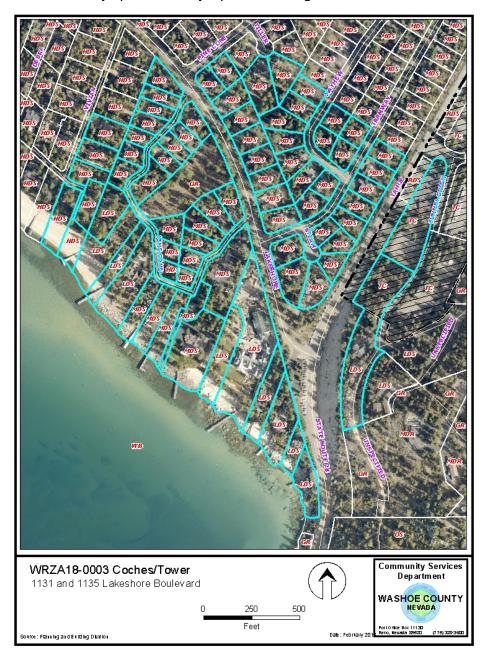


Exhibit D

Public Notice

Pursuant to Washoe County Development Code Section 110.821.20 public notification consists of notification by mail of at least 30 separate property owners within a minimum 750 foot radius of the subject property. This proposal was noticed within a 750 foot radius of the subject property, noticing 76 separate property owners. Also, a notice setting forth the date, time and place of the public hearing was published in the Reno Gazette Journal 10 days prior to today's public hearing.



NOTICING MAP